



A comparative research study on relative humidity in the soil in four different regions of Israel

School Name: "Afek" Experimental School for Sustainability, Rosh Ha'Ayin, Israel

Teacher's Name: Goldi Lev

Students' Names:

Daniel Berliner, Sari Sholking, Shai Cohen, Ella Apelbom, Ori Samson, Maya Hanasav, Amalya Mor, Yontan Fishbine, Harel Levy, Guy Sason, Omer Cohen, Aviv Or, Yuval Rimon, Aviv Berkovich, lavi ashtamker, kfir levy

The research was conducted in collaboration with Begin Dimona, Alterman Herzliya, and Dir Hanna schools.







A comparative research study on relative humidity in the soil in four different regions of Israel.

Summary

The Problem

This comparative study examined the impact of soil type on relative humidity across four schools in Israel, conducting a year-long collaborative research project. Soil plays a crucial role in water retention, infiltration, and evaporation, directly influencing agriculture, ecological stability, and water resource management. Different soil types have varying capacities to retain moisture, affecting local humidity levels and environmental conditions. To explore these variations, students followed the SMAP protocol, conducting research under identical conditions on the same days each week. They participated in cultural learning sessions, studying Arabic and Hebrew, and later reconvened to exchange data and draw conclusions. Understanding these soil-related differences is essential for sustainable water management and efficient land use planning, particularly in diverse climatic regions like Israel.

Research Question:

How different Soil Type influences Relative Humidity in Four Regions of Israel?

Objectives Set

- To analyze the effect of different **soil types** (sandy, clayey, loamy) on **relative humidity** in four distinct **geographic regions** of Israel.
- To assess how **climatic factors** (precipitation, evaporation, and cloud cover) interact with soil moisture retention.
- To provide data-driven insights that support agricultural planning and environmental sustainability.
- To contribute to global soil-climate research through the GLOBE program and SMAP protocol.

Conclusions

- Clay soils (Rosh HaAyin) retain higher moisture levels due to fine particle size and high water absorption capacity.
- Sandy soils (Dimona) have low moisture retention, influenced by high evaporation rates in arid climates.
- Red Loam (red sandy clay soil) soils (Dir Hanna) show moderate moisture retention, balancing water absorption and drainage effectively.
- Mixed sandy-clay soil (Herzliya, near the mediterranean sea)
 demonstrates humidity variations linked to proximity to the
 sea, with fluctuating moisture levels.
- These findings highlight the importance of **soil type in** sustainable water resource management and agricultural adaptation.
- Future research should expand seasonal observations, integrate predictive modeling, and examine additional factors like vegetation and erosion to refine soil-climate interaction analysis.

Introduction

Description of the Problem

In an era of rapid climate change and environmental challenges, understanding the interaction between soil type and relative humidity is critical for sustainable water management and agricultural development. Soil properties affect water infiltration, retention, and evaporation, which in turn influence local humidity, plant growth, and ecosystem stability. Israel, with its diverse climatic regions, provides an ideal setting for studying these interactions.

Significant variations exist in **soil moisture retention** across different regions, impacting **agriculture**, **water conservation**, **and land-use planning**. By examining how **soil type influences humidity levels**, this study contributes to a broader understanding of **earth systems and environmental sustainability**.

Soil moisture plays a crucial role in **Earth's water cycle**, affecting **climate regulation**, **drought resilience**, **and ecosystem health**. Understanding **how different soil types retain water** can help improve **irrigation efficiency**, **prevent soil degradation**, **and optimize land management practices**.

This research is particularly relevant for **semi-arid and arid regions**, where **water scarcity is a growing concern**. By identifying **patterns in soil moisture retention**, policymakers, farmers, and environmental scientists can **develop better strategies for water conservation and sustainable agriculture**.

Moreover, this study aligns with **global scientific efforts** to monitor **soil-climate interactions**, using standardized data collection methods such as the **GLOBE SMAP protocol**. This ensures that the findings contribute to **both local and international environmental research initiatives**.

Community Relevance

The findings of this study have direct implications for local communities, particularly in agriculture, urban planning, and environmental sustainability. In Israel, where water resources are limited, understanding soil moisture retention can help improve crop selection, irrigation techniques, and land management policies.

Additionally, this research fosters scientific collaboration between different communities, including Jewish and Arab schools, through a shared commitment to environmental monitoring and data collection. By engaging students and educators in citizen science initiatives, this project promotes environmental awareness, scientific literacy, and community-driven sustainability efforts.

The study's findings will help local communities:

- Improve agricultural planning based on soil moisture patterns.
- Optimize water usage in irrigation and conservation efforts.
- **Develop long-term land-use strategies** that align with climate resilience.
- Enhance environmental education and awareness through collaborative research.

By addressing both scientific and practical concerns, this research bridges the gap between academic study and real-world environmental challenges, making a meaningful impact at both the local and global levels.

Research Methods

Link Between Datasets and Research Questions

The data collected in this study directly addresses the research question: "How does soil type influence relative humidity in different regions of Israel?". By analyzing soil moisture retention across four geographic locations, the study examines the correlation between soil type, atmospheric humidity, and climatic conditions. The research employs the GLOBE SMAP protocol, ensuring accurate and standardized data collection, allowing for comparative analysis and contributing to global environmental research.

This study was conducted in **four distinct regions in Israel**, representing **different climatic zones and soil types**:

- 1. Dimona (Negev Desert Arid Climate)
 - Climate: Extreme aridity, low precipitation (<200mm annually), high evaporation.
 - Soil Type: Sandy soil, characterized by low water retention and rapid drainage.
- 2. Dir Hanna (Mediterranean Climate Northern Israel)
 - Climate: Moderate rainfall (600–800mm annually), hilly terrain with seasonal variations.
 - Soil Type: Loam soil (red clay), with balanced moisture retention and drainage.
- 3. Rosh HaAyin (Transition Zone Central Israel)
 - Climate: Semi-arid, moderate precipitation (400–500mm annually).
 - Soil Type: Clay soil, with high moisture retention and slower infiltration.
- 4. Herzliya (Coastal Region Mediterranean Climate)
 - Climate: Humid due to proximity to the sea, seasonal rainfall (700–1000mm annually).
 - Soil Type: Mixed sandy-clay soil, influenced by sea moisture and urbanization.

The **geographic and climatic diversity** of these study sites enables a **comprehensive analysis** of soil-moisture interactions under varying environmental conditions.

Data Collection: GLOBE Protocols and Field Methods

The study followed the **GLOBE SMAP protocol**, using standardized methods for **soil and humidity data collection**.

Sampling Methodology:

- Soil samples were collected from each study site using randomized sampling techniques.
- A total of multiple soil samples were taken at a 5cm depth to assess surface moisture retention.
- The samples were classified based on soil texture (sand, clay, loam) and analyzed for moisture content.

Field Measurements:

- Soil Moisture Measurement:
 - Samples were weighed before and after drying to determine moisture content.
 - A heat lamp was used to standardize drying conditions.
- Atmospheric Humidity and Climate Data:
 - Relative humidity, temperature, and precipitation were recorded at each site.
 - Data was collected using LABDISC ENVIRO
- Cloud Cover and Additional Observations:
 - Cloud type and coverage percentage were documented to analyze atmospheric influence on soil moisture using the GLOBE clouds protocol.













The dataset collected in this study is **comprehensive and scientifically robust**, enabling a direct evaluation of the **relationship between soil type and relative humidity**. By integrating **soil texture analysis**, **atmospheric measurements**, **and climatic variables**, this research provides **significant insights into soil-climate interactions**.

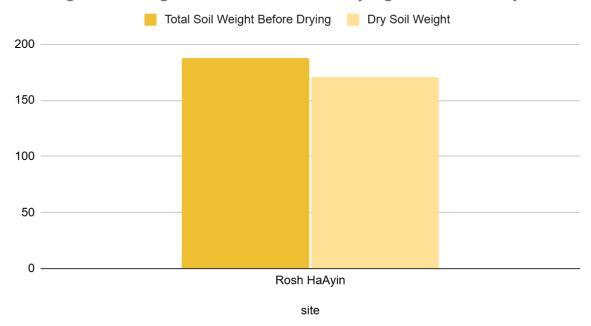
The results can be applied to:

- **Agricultural optimization** understanding soil moisture patterns for better crop selection and irrigation management.
- Environmental sustainability developing efficient water conservation strategies.
- Scientific modeling contributing to global climate research through the GLOBE program.

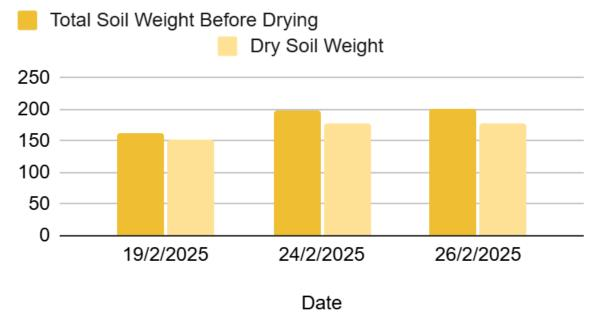
This study highlights the critical role of soil properties in local and regional humidity regulation, offering valuable data for future research and policy development.

Results

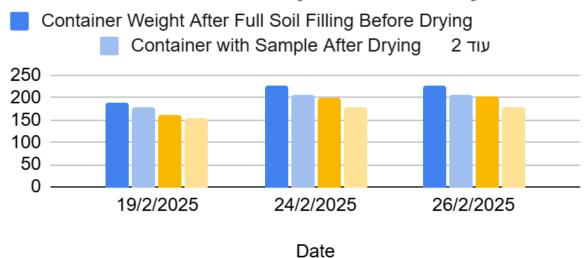
average soil weight before and after drying in Rosh HaAyin



Total Soil Weight Before and after Drying: Rosh HaAyin



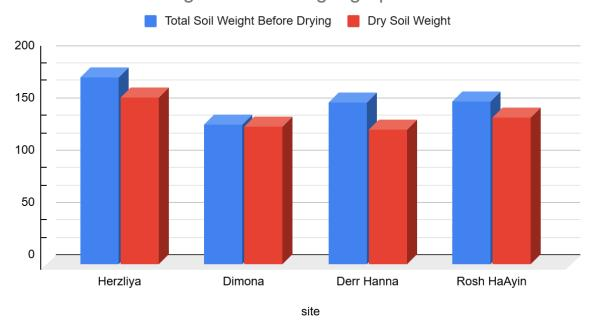
Soil Relative Humidity: Rosh HaAyin Site

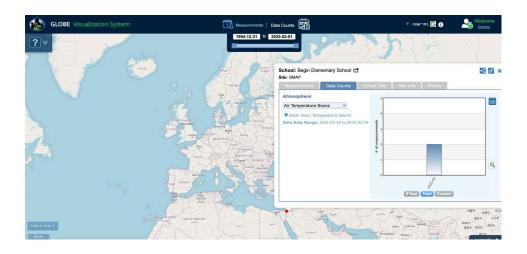


soil moisture retention across four geographic locations: soil type, atmospheric .humidity, and climatic conditions

	Daah	Daah	Daah							Center	Center	
1	Rosh HaAyi	Rosh HaAyi	Rosh HaAyi	North	North	North	South	South	South	- Herzliy	- Herzliy	Center -
1	n Clay	n Clay		Loam	Loam	Loam	Sandy	Sandy	Sandy	a	a	Herzliya
Research Site	Soil	Soil	Soil	Soil	Soil	Soil	Soil	Soil	Soil	Sandy	Sandy	Sandy
Date	19/2	24/2	26/2	19/2	24/2	26/2	19/2	24/2	26/2	19/2	24/2	26/2
Air Temperature	8	7	15	20	7	8	20.7	13	13	17	17	18
Air Humidity	17.2	48	45	50	89	89	39.5	43.4	40	64	49	47
1	Altocu mulus	Cumul onimb us	Cirrus (Light Feath (er	Cirrus	Cumul us	Altocu mulus	Cumul us	Altostr atus	Altocu mulus	Altocu mulus	Cirrostr atus	Cirrocum ulus
Sky Cloud % Coverage	50-90	50-90	0-10	20-50	100	50-90	0.7	0.9	9-50% 0%	50-90	50-90	20-50
Precipitation Amount	0	2	0	10	18	0	0	7	0	0	0	0
Soil Condition	Moist	Wet	Wet	Wet	Wet	Wet	Dry	Dry	Dry	Wet	Wet	Moist
a) Container) Weight Before Filling with Soil grams	26	26	26	26	26	26	26	26	26	26	26	26
b) Container) Weight After Full Soil Filling Before Drying	188.2 5	225.8 5	227.8 5	171	190	183	157	161.8 6	160.9 2	197	205	215
1 ' ' 1	162.2 5	199.8 5	201.8 5	145	164	157	131	135.3 6	134.9 2	171	179	189
1 , , , , ,	179.7 1	204.6 7	205.2 1	153.4	163	147	156.2 9	159.1 4	159.8 2	183	192	189
1 ' '	153.7 1	178.6 7	179.2 1	127.4	138	121	130.2 9	133.1 4	133.8 2	155	164	161
Water Weight in Grams	8.54	21.18	22.64	17.6	26	26	0.71	2.72	1.1	14	13	26

soil moisture average across four geographic locations









Conclusion

This research study examined the impact of soil type on relative humidity across four different regions in Israel using the GLOBE SMAP protocol. By analyzing soil moisture retention in Dimona, Dir Hanna, Rosh HaAyin, and Herzliya, the study demonstrated the significant role of soil composition in regulating water availability and atmospheric humidity.

Key Findings:

- Clay soils (Rosh HaAyin) retained the highest moisture levels due to fine particle size and high water absorption capacity, making them more resistant to evaporation.
- Sandy soils (Dimona) exhibited low moisture retention, influenced by high evaporation rates in arid climates, which supports the need for effective water conservation in desert regions.
- Red Loam (Dir Hanna) demonstrated moderate moisture retention, balancing water absorption and drainage, making it suitable for agriculture.
- Mixed sandy-clay soils (Herzliya, near the Mediterranean Sea) showed humidity variations influenced by proximity to the sea, with fluctuating moisture levels affected by atmospheric humidity.

These results confirm that soil type plays a critical role in moisture retention and climate interactions, impacting agriculture, water conservation, and land management strategies.

Social and Educational Impact

Beyond its scientific value, this research was conducted as a collaborative learning project between Jewish and Arab students, fostering coexistence, teamwork, and shared scientific inquiry. The study not only advanced environmental understanding but also promoted social cohesion, encouraging dialogue and cooperation among diverse communities.

Conducting research in a shared learning environment is particularly significant in Israel, where educational initiatives that bring different communities together contribute to greater social understanding and mutual respect. This study exemplifies how scientific collaboration can serve as a bridge for cultural and educational exchange, reinforcing the

importance of joint problem-solving for environmental and societal challenges.

Future Research Recommendations:

- Expand seasonal observations to assess variations in soil moisture throughout the year.
- Integrate predictive modeling to improve understanding of long-term soil-climate interactions.
- Examine additional environmental factors such as vegetation cover, erosion, and urbanization to refine insights into soil and water conservation strategies.

This study underscores the importance of soil type in sustainable resource management while simultaneously promoting social and educational collaboration. The findings not only contribute to scientific knowledge on land-atmosphere interactions but also highlight the value of cooperative learning in advancing both environmental awareness and social harmony in Israel.

Bibliography

Materials Listed

To ensure accurate and standardized data collection, the following materials and tools were used in this research study:

Field and Laboratory Equipment:

- Soil sampling tools (small shovels, scoops, and containers) for collecting soil samples.
- Digital scales for measuring soil weight before and after drying.
- Heat lamps for drying soil samples and determining moisture content.
- Hygrometers for measuring air humidity at different research sites.
- **Thermometers** for recording air temperature.
- **Precipitation gauges** for measuring rainfall amounts at each location.
- Cloud observation charts for identifying cloud types and coverage percentages.
- Data recording sheets and notebooks for documenting field observations.

GLOBE Materials Used

This study followed the **GLOBE SMAP protocol**, using the following GLOBE-approved materials and methods:

- **GLOBE Soil Moisture Protocol** for systematic measurement of soil moisture levels.
- **GLOBE Atmosphere Protocol** for recording air temperature, humidity, and cloud cover.
- **GLOBE Cloud Identification Guide** for classifying cloud types and sky coverage.
- GLOBE Data Entry System for uploading collected data into the global research database.

- **GLOBE-approved sensors** for air humidity and temperature measurement.
- GLOBE precipitation measurement tools for collecting rainfall data.

By using GLOBE-certified materials and methods, the study ensured data accuracy, international comparability, and alignment with global environmental monitoring efforts.